Iowa Site Inventory Form State Inventory Number: 44-00367 ☐ New ☐ Supplemental 9-Digit SHPO Review & Compliance (R&C) Number: _____ **State Historic Preservation Office** (January 2016) □ Non-extant Year: Read the lowa Site Inventory Form Instructions carefully, to ensure accuracy and completeness before completing this form. The instructions are available on our website. **Property Name** A) Historic name: <u>Crane Building</u> B) Other names: 2023 downtown survey # DT-072 Location A) Street address: 103-105 W. Monroe B) City or town: Mount Pleasant (Vicinity) County: Henry C) Legal description: Rural: Township Name: ___ Township No.:___ Range No.:___ Section: Quarter: of Quarter: Urban: Subdivision: Original Block(s): 7 Lot(s): Lot 8 - W 38.1' of E 75' Classification A) Property category: Check only one B) Number of resources (within property): If eligible property, enter number of: □ Building(s) If non-eligible property, ☐ District Contributing Noncontributing enter number of: ☐ Site 1 Buildings Buildinas ☐ Structure Sites Sites ☐ Object Structures Structures Objects Objects Total **Total** C) For properties listed in the National Register: National Register status: Listed De-listed NHL NPS DOE D) For properties within a historic district: Property contributes to a National Register or local certified historic district. Property contributes to a potential historic district, based on professional historic/architectural survey and evaluation. Property *does not* contribute to the historic district in which it is located. Historic district name: Mt Pleasant Downtown Historic District Historic district site inventory number: 44-02280 E) Name of related project report or multiple property study, if applicable: MPD title Historical Architectural Data Base # Intensive Level Historical and Architectural Survey of Downtown Mt Pleasant, Iowa HADB-02986 Function or Use Enter categories (codes and terms) from the lowa Site Inventory Form Instructions A) Historic functions **B)** Current functions 02E06: COMMERCE/TRADE / jewelry store 02E: COMMERCE/TRADE / specialty store 02E03: COMMERCE/TRADE / clothing 02G02: COMMERCE/TRADE / restaurant 04F: GOVERNMENT / post office Description Enter categories (codes and terms) from the Iowa Site Inventory Form Instructions A) Architectural classification **B) Materials** 09F05: Commercial / brick front Foundation (visible exterior): <u>04C: Limestone</u> Walls (visible exterior): 03: Brick Roof: 15C: Rubber

Other:

Site Number: <u>44-00367</u> Address: <u>103-105 W. Monroe</u>	City: Mt Pleasant County: IA District Number: 44-02280
Statement of Significance	
A) Applicable National Register Criteria: Mark your opin Criterion A: Property is associated with significant events. Criterion B: Property is associated with the lives of significant p Criterion C: Property has distinctive architectural characteristic Criterion D: Property yields significant information in archaeolo	cs.
B) Special criteria considerations: Mark any special con ☐ A: Owned by a religious institution or used for religious p ☐ B: Removed from its original location. ☐ C: A birthplace or grave. ☐ D: A cemetery	
C) Areas of significance Enter categories from instructions 05: Commerce	D) Period(s) of significance
E) Significant dates Construction date 1883	F) Significant person Complete if Criterion B is marked above
1920, 1983 G) Cultural affiliation Complete if Criterion D is marked above	H) Architect/Builder Architect
	Builder/contractor
1 2	
3 4	
Form Preparation Name and Title: Rebecca Lawin McCarley / researc Organization/firm: SPARK Consulting / Mt Pleasant H Street address: 1630 Park Ave SE City or Town: Cedar Rapids	ch by Lisa Oekten & Pat White Date: March 15, 2024 IPC E-mail: sparkconsulting@octaspark.com Telephone: 319-200-9767 State: IA Zip code: 52403
ADDITIONAL DOCUMENTATION Submit the follow	
 A) For all properties, attach the following, as specified 1. Map of property's location within the community. 2. Glossy color 4x6 photos labeled on back with punique photo number. 3. Photo key showing each photo number on a mumber to indicate the location and directional visiting. 	or o
State Historic Preservation Office (SHPO) Use Only I	Below This Line
The SHPO has reviewed the Site Inventory and concurs with a Yes Mo More research recomm This is a locally designated property or part of a locally	above survey opinion on National Register eligibility: nended
Comments:	
SHPO authorized signature:	

Site Number: 44-00367
Related District Number: 44-02280

Page 1	
Crane Building	Henry
Name of Property	County
103-105 W. Monroe St	Mount Pleasant
Address	City

7. Narrative Description

This two-story brick commercial building retains elements from three periods of construction and remodeling - the original construction in 1883, the reconstruction as a two-story building after a devasting fire in 1920, and the remodeling of the building in 1983. The overall design with a center bay, including the red brick and stone accents on the second story, dates to the original construction in 1883. While the building was largely destroyed by the 1920 fire, historic images show these elements on the façade of the earlier building. The center entrance on the first story, providing access to the second story, remains in its original location, and it is flanked by decorative cast iron columns dating to the 1883 construction. The slightly projected center bay on the second story is the lower section of a center bay that extended to the top of the building when it was three stories, retained with a modified top in the 1920 reconstruction. This section retains its original second story window opening with stone sill, narrow oneover-one-light double-hung window, and stone lintel with shoulders. The small square opening with stone lintel with pediment added as part of the 1920 rebuilding. As rebuilt in 1920, the second story windows were each a group of four one-over-one-light double-hung wood windows with transom windows, with the center two windows wider than the side windows. The window openings were reduced in size in 1983, with brick installed in the original transom area. While the windows retain this configuration of four windows in these sizes, smaller double-hung windows have been installed, with paneling above the windows. Each of the storefronts was also remodeled in the 1983 work, with brick added to the bulkheads under the large display windows. The transom area above the windows and entries is clad in vertical wood panels. A canopy with columns on short brick piers was also installed across the front of this building, as well as the corner building to the east, as part of the 1983 remodel of both of these properties. The rear (north) elevation faces an open space behind this building. Each half of the building has a rear entry on the first story and two windows on the second story. The windows have stone lintels and sills, with smaller double-hung windows and wood paneling installed in the openings.

8. Narrative Statement of Significance

The Crane Building appears to be eligible for listing on the National Register of Historic Places as a contributing building within the potential Mount Pleasant Downtown Historic District. The building contributes to the historic commercial character of the downtown. While it is a mix of periods of construction and remodeling, the building retains sufficient integrity to convey its significance as a historic commercial building in a historic district.

Based on research and evaluation conducted to date, this building does not appear to likely be individually eligible for listing on the National Register of Historic Places.

Developmental history of property

The first brick building on this site was built in 1864. The *Home Journal* on April 30, 1864, notes that W.L. Smith and C.A. White removed old building east of Union Block and began work on new brick block. The new building would be three stories. The first story would be business rooms, the second story would be offices, and the third story would be halls for the Masons and Templars. The property was later owned by George Spahr for many years, and it had a serious fire. It was then purchased by F.B. Crane and

Site Number: 44-00367
Related District Number: 44-02280

<u>Pag</u>	е	2

Crane Building Name of Property	Henry County
_103-105 W. Monroe St Address	Mount Pleasant City

reconstructed, eliminating the third story ("The Bystander's Notes," *Mt Pleasant News,* February 24, 1938, 2).

The 1869 birds-eye view shows a three-story building with a side gable roof on this property. It is slightly shorter than the building to either side. Per original numbering, the two stores in this building would have been No. 29 and No. 30, numbered west to east. George H. Spahr advertised his men's clothing store in the east half at No. 30 in May 1869, then moving two doors to the west into the east store of Union Block by 1870. The 1870 city directory lists John Shrock, professor of penmanship, in Harbin's block, No. 30, W. Monroe. Reuben Eshelman is listed with his clothing and men's furnishing stores at both 27 (in Union Block) and No. 29, W. Monroe. Dentist Henry R. Kern was in an office above No. 29. S. Bryan advertises his photography studio at No. 29 on the north side in May 1873.

John S. Woolson sold the W 20 ft of the east half of Lot 8 in Block 7 to George W. Spahr on October 1, 1878. J.C. Harbin then sold the W 18 ft of the E 56 feet of Lot 8 in Block 7 to George Spahr on February 28, 1883. Thus, George Spahr owned this full property – the west 38 feet of the east 75 of Lot 8.

George Spahr acquired the second parcel after a fire destroyed the buildings on the site. Fire broke out on the north side of the square in the Harbin and Talbot buildings on December 31, 1882. The clothing stock of George Allen and boots and shoes of John Wallbank were carried across to the park, and the fire threatened Union Block to the west and the bank building to the east. Hervey Crane's stock of stationary and jewelry in the east room of Union Block was removed as a precaution, as well as items in the bank building to the east. The fire was confined to the buildings owned by George Spahr, J.C. Harbin, and George Talbot. The front of the Spahr and Harbin buildings fell, though the Talbot front (to the east) was mostly left in place (Another Fire!" *Mount Pleasant Journal*, January 4, 1883, 3). George H. Spahr then built a new building on this site in 1883 – the three-story building with oriel windows depicted in historic photographs.

The 1886 Sanborn fire insurance map shows a three-story, brick building, with a central stairway on the interior. A center wall on the first floor divides the building into two commercial spaces. There are oriel windows on the 2nd and 3rd floors. The address of the west section of the building is 117 Monroe and it is used for a clothing store. The address of the east section of the building is 118 Monroe and the store offers books, watches and jewelry. The second floor of the building is used for offices. The third floor is a photography studio, with a skylight in the back, northwest corner.

The post office moved from the building second from the west end of the block at 123 W. Monroe to the east room of this building in the late 1880s.

The 1892 Sanborn fire insurance map shows the same footprint for the building as the previous map. The address of the west section of the building is 117 / 109 West Monroe, and it continues to be used for a clothing store. The address of the east section of the building is 118 / 105 West Monroe, and the space is now used for the Post Office. The second floor of the building is used for offices. The third floor is a photography studio, with a skylight in the back, northwest corner.

The 1893 city directory lists men's clothing and gent furnishings store of George W.S. Allen & Co at 107 W. Monroe, which would be the west half of this building. Likely on the second story, Mrs. M.V. Northrup

Site Number: 44-00367
Related District Number: 44-02280

Pag	е	3

Crane Building Name of Property	Henry County
_103-105 W. Monroe St Address	Mount Pleasant City

is listed at 105 W. Monroe as a dressmaker. Photographer S. Cutler is also listed at 107 W. Monroe, likely on the third story.

The 1899 Sanborn fire insurance map shows the same footprint for the building as the two previous maps. The building is shown to be 40' in height. The address of the west section of the building is 109 West Monroe, and it continues to be used for a clothing store. The address of the east section of the building is 105 West Monroe it continues to be the Post Office. The second floor of the building is used for offices. The third floor is a photography studio, with a skylight in the back, northwest corner.

In June 1908, the room in the Spahr building on the north side of the square had been vacated by the post office, and it was being remodeled for the restaurant of James Allender. He had previously run a restaurant on the west side ("A New Restaurant," *Mt Pleasant Daily News*, June 23, 1908, 3).

The 1909 Sanborn fire insurance map shows the same footprint for this 3-story, brick building as the previous maps. The building is shown to be 38' in height, with 12' ceilings on each floor. The address of the west section of the building is 109 West Monroe and it continues to be used for a clothing store. The address of the east section of the building is 105 West Monroe and it is now used as a restaurant. The usage of the 2nd and 3rd floors is not shown, but there is still a skylight in the back northwest corner.

The 1911-12 city directory lists the restaurant of James F. Allender on the north side of the square. The clothing store of G.W.S. Allen & Co is also listed on the north side of the square, though they are listed for several years in newspaper ads between 1893 and 1911 on N. Jefferson.

On Christmas night of 1919, fire destroyed the building of George H. Spahr on the north side of the square. The Farmers and Merchants Bank and the B and D Café were on the first floor, with the offices of George B. Bartlett and the Commercial Rating Association on the second story. The third story was used for storage by Spahr (*Mt. Pleasant Free Press*, published in the *Washington Democrat*, December 31, 1919, page 4). Farmers and Merchants Bank were occupying this space while remodeling their building at the west end of the block at 125 W. Monroe in 1919, then moving back into their expanded space.

On 8 April 1920, George H. Spahr, via warranty deed, sold the W 38 ½ of the E 75 of lot 8 block 7 to F.B. Crane (Transfer Book "1", page 8). An article on the sale notes that property is just to the west of the National State Bank and one of the choicest business locations in town. The building had been recently gutted by fire ("Crane Buys Spahr Block," *Mt. Pleasant Daily News*, April 8, 1920, page 4).

In comparison of historic photographs from before and after the fire, portions of the old façade appear to have been incorporated into the new façade. In May 1920, work was noting as progressing rapidly on the Crane building. It was being rebuilt as a two-story, instead of three-story, building. F.B. Crane would occupy the west half of the building for his jewelry store. The second story would be offices for professional men (*Mt Pleasant Daily News*, May 17, 1920, 4). In September 1920, the *Mt Pleasant Daily News* reported that the new Crane building was filling up with tenants. F.B. Crane was occupying the west room on the first story, with the Women's Shop in the east room. On the second story, Dr. Westfall had the west front suite and Dr. Gardner the east front suite. The two rear suites were still available ("New Crane Building Filling Up," *Mt Pleasant Daily News*, September 4, 1920, 3).

Site Number: 44-00367
Related District Number: 44-02280

Page 4	
Crane Building	Henry
Name of Property	County

103-105 W. Monroe St Mount Pleasant City

The 1920 Sanborn fire insurance map now shows a 2-story, brick building (26' in height; 12' ceilings) with a central stairway on the interior. A center wall on the first-floor divides the building into two commercial spaces. The oriel windows are now gone. The address of the west section of the building is 107 W Monroe and it is used for a jewelry store. The address of the east section of the building is 105 W Monroe and it is a clothing store.

On September 4, 1920 ("Mt. Pleasant Daily News", page 3), C. Moon & Co. announced the opening of their Millinery and Women's Furnishing Goods store at 105 West Monroe, 1 Door East of F.B. Crane's Jewelry Store. By June 25, 1925, C. Moon & Co. are advertising a Closing Out Sale (Mt. Pleasant, Iowa, Free Press). Telephone directories list them on the north side of the square in 1921, 1923, 1925, and 1927.

Offices were listed on the second story of the Crane Building through the 1920s and 1930s, including Dr. E.A. Stewart (1923), attorney Joseph Newbold (1925), the Fair Association (1925-27), dentist Dr. M.W. Munger (1925-1957), Dr. J.T. McConnaughey (1937), Dr. George Sutton (1941-1950), and attorneys McCoid McCoid & McCoid (1937) and then McCoid & McCoid (1939-1952).

The 1938 city directory lists F.B. Crane & Son on the north side of the square, under categories of jewelry store, jewelry repairing, optometrist, and gift shop. They continue to be listed here in telephone directories through the 1940s. Newspaper ads noted F.B. Crane and his son B.D. Crane.

Spurgeon Mercantile Store, later Spurgeon's, opened a store in Mount Pleasant on April 10, 1924. The original location was in the building to the east at 101 West Monroe, on the northeast corner of the square. An article on the store in September 1934 notes that they had later enlarged their quarters by taking over the room in the Crane building to the west (no date noted) ("Several Merchants in Business Here Over Fifty Years," *Mt Pleasant News*, September 25, 1934, 5).

The 1942 Sanborn fire insurance map shows a 2-story, brick building, 26' in height, with a central stairway on the interior, leading to the 2nd floor. The address of the west section of the building is 107 W Monroe and it is used for a jewelry store. A portion of the east wall of the building's first floor has been removed and now opens into the adjoining building, which is a department store, with an address of 101-103 W Monroe.

An article in the *Mt Pleasant News* notes that the remodeling for Spurgeon's was completed, including new counters and new lighting on the interior. A new storefront was also installed on the west section of the store ("Spurgeon's Store Has New Look," *Mt Pleasant News*, December 9, 1948, 1).

On 19 November 1946, the title of the property was changed from Fred B. Crane to Edna D. Crane (Transfer Book "1", page 190).

Telephone directories in the early 1950s continued to list F.B. Crane & Son, Jewelers and Optometrists, in the west store of this building on the north side of the square. The 1955 city directory lists then at 107 W. Monroe, which then shifts to the new numbering of 105 W. Monroe by the 1957 city directory. F.B. Crane & Son continues to be listed here through the 1964 city directory.

Site Number: 44-00367
Related District Number: 44-02280

P	ag	е	5

Crane Building Name of Property	Henry County
103-105 W. Monroe St Address	Mount Pleasant City

Offices continue to be listed on the second story. Gem Loan & Insurance Agency was listed above Crane's Jewelry store, and occasionally above Spurgeon's, in telephone and city directory from 1948 to 1966. The law office of Eugene C. McCoid is listed here in 1955 and 1957. The dentist, Dr. M.W. Munger, remained listed here through 1957. Dr. Wm H. Megorden is here from 1948 to 1951. William C. Swan, CPA, is listed in the Crane Building from 1952 to 1966.

On 1 January 1963, Baron Crane, et al, sold the W 38 ½' of the E 75' of lot 8 block 7 (plus other lots) to Charles R. McCuen (Transfer Book "2", page 8). The sale included this building (F.B Crane, part of Spurgeon's), the corner building (once a bank, now Spurgeon's), and the building to the north of the corner building (City Cab) ("Crane Building at Northeast Corner of Square Is Sold," *The Mount Pleasant News*, December 31, 1962, 1).

In April 1965, Baron D. Crane sold the F.B. Crane and Son jewelry store to Arnold DeJaynes of New London (*The Mount Pleasant News*, May 1, 1965, page 1). DeJaynes Jewelry Store, located on the north side of the square, celebrated a centennial anniversary...The store, first established in Mt. Pleasant in 1867 by Hervey N. Crane, was purchased by Mr. and Mrs. Arnold DeJaynes from Baron Crane in May of 1965 (*The Mount Pleasant News*, November 18, 1967, page 3).

Spurgeon's remained in the corner building and the east store of this building until the construction of their new building on N. Main was completed in 1970. The Essex operated in the space to the east from 1970 to 1973 (unknown if also in this space). On 18 September 1972, Charles R. and Alice Jean McCuen sell the property to the Iowa Investment Corporation. The wall between this corner building and the building to the west removed for Spurgeon's was likely rebuilt at this point, as separate stores then operated in each building.

The 1976 city directory lists Dee Jays Fabric at 103 W. Monroe and DeJaynes' Jewelers at 105 W. Monroe. The building was vacant in 1981.

On 31 March 1982, the Iowa Investment Corporation sold the property (along with other properties) to John L. Archer and Arnold G. Arledge, who in September of 1983, transferred the property into the Iris City Investment Company (Transfer Book "3", page 8).

"Three vacant downtown buildings will be renovated...(the buildings) feature four business fronts (and) adjoin one another in the 100 block of West Monroe. The buildings have been vacant for 4 $\frac{1}{2}$ years" (August 15 - Events of 1983 - *The Mount Pleasant News*, December 31, 1983, page 3).

The wall between this building (103-105 W Monroe) and the corner building (101 W Monroe) that had been removed due to the expansion of Spurgeon's Department Store, was replaced during this major renovation.

"Baskin-Robbins will be located at 105 West Monroe...Prottsman's store will be located at 103 West Monroe, immediately west of Fashion Crossroads" (*The Mount Pleasant News*, April 11, 1984, page 1).

On 31 December 1985, the Iris City Investment Company transferred the W 38.1' of the E 75' of lot 8 block 7 (2984 square feet) to DE-WY Partners, known to be DeJaynes & Wyse (Transfer Book "3", page 8).

Site Number: 44-00367
Related District Number: 44-02280

Page 6	
Crane Building	Henry
Name of Property	County
_103-105 W. Monroe St	Mount Pleasant
Address	City

The 1986 city directory lists Cobblestones Clothiers at 103 and Baskin Robbins at 105, with apartments above each store. The 1993 city directory lists Vantrump Clothing at 103 and Charles & Charles Records at 105. The 2001 city directory lists 103 as vacant and 105 as Farmers & Merchants Bank & Trust. The 2011 city directory lists Classique Design at 103 and Farmers & Merchants Bank & Trust at 105.

The building has been owned since August 2019, by J. & L. Enterprise Properties, LLC (John D. and Lin Klopfenstein), who purchased the building in November 2005.

This commercial building is partially occupied in 2023 by Classique Design, a salon and spa, located at 103 W Monroe (east side of the building). Tres Tacos Mas Taqueria, a restaurant specializing in authentic Mexican cuisine, recently closed. The restaurant operated at 105 W Monroe (west side of the building).

9. Major Bibliographical References

Biographical Review of Henry County, Iowa. Chicago, IL: Hobart Publishing Company, 1906.

Building and sign permits, City of Mount Pleasant, Iowa

City and telephone directories, Mt Pleasant:

Bowron, Watson. Henry County Directory for 1859-60. Burlington, IA: Watson Bowron, 1859. Annawalt & Lawrence's Bi-ennial Mt Pleasant Directory. Burlington, IA: Hawk-Eye Steam Printing House. 1867.

Annewalt, E.H., compiler. Mount Pleasant City Directory. Burlington: Daily Gazette, 1870.

Mount Pleasant City Directory for 1893. Mt. Pleasant, IA: Francis D. Craig, 1893.

Mason, George T. Directory of Henry County, Iowa, 1911-12. Mt. Pleasant, IA: The News, 1911.

Mount Pleasant Telephone Company. Telephone directories issued in 1913, 1915, 1918, 1921, 1925, 1927, 1937, 1939, 1944, 1948, 1950, 1952.

Groce, W.H. The City Directory of Mt. Pleasant, Iowa. Mt Pleasant: Groce, 1938.

Johnson Publishing Co. *Mt Pleasant, Iowa*. City directories issued in 1955, 1957, 1960, 1964, 1966, 1968, 1970, 1873, 1976, 1981, 1986, 1993, 2001, 2011. Manitowoc, WI: Johnson Publishing Co.

Cornerstones. Mt Pleasant: Mt. Pleasant Beautiful Committee, 1991.

Henry County Bicentennial Commission (HCBC). *The History of Henry County.* Dallas, TX: National ShareGraphics, Inc., 1982.

Henry County Historical Society. Vertical files and albums in files at Mt Pleasant Public Library.

Henry County Heritage Trust. Collection of historic images, in files and posted in Facebook albums. Collection in former Saunders School, Mount Pleasant, Iowa.

Henry County Recorder's Office / Henry County Auditor's Office. Property records, transfer books, and deed records. Henry County Courthouse, Mt Pleasant, Iowa

Site Number: 44-00367
Related District Number: 44-02280

<u>Page</u>	7

Crane Building Name of Property	Henry County
103-105 W. Monroe St Address	Mount Pleasant City

History of Henry County, Iowa. Chicago: Western Historical Company, 1879.

Jaynes, Peter H., ed. *Highlights of Henry County History 1833-1976*. Burlington, IA: Doran & Ward Lithographing Co., 1977.

Koch, Augustus. *Birds-Eye View of the City of Mount Pleasant, Henry County, Iowa*. Chicago, IL: Merchants Lithographing Co, 1869. In collection of Henry County Heritage Trust and Mount Pleasant Public Library, Mount Pleasant, Iowa.

Mount Pleasant Beautiful. Mt Pleasant: Mt Pleasant News Company, 1909. Reprint issued in 1988.

Mount Pleasant, Iowa, Sesquicentennial, 1835-1985 (MPS). Mt Pleasant, IA: The Committee, 1985

Naumann, Molly Myers. *Architectural and Historical Resources of Mount Pleasant, IA.* National Register of Historic Places Multiple Documentation Form, May 1991. On file with the State Historic Preservation Office, Des Moines, IA.

Portrait and Biographical Album of Henry County, Iowa. Chicago: Acme Publishing Co., 1888.

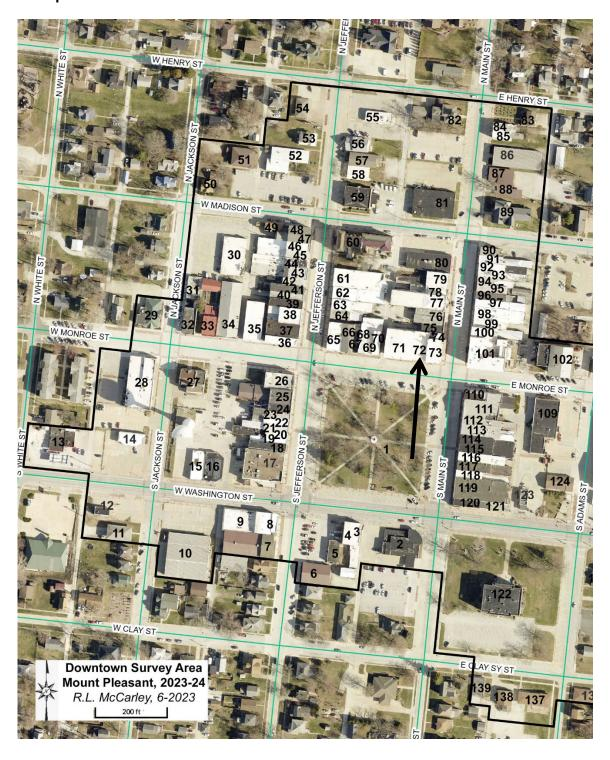
Sanborn Map Company. *Mount Pleasant, Iowa*. Fire insurance maps for 1886, 1892, 1899, 1909, 1920, 1942. Library of Congress, Geography and Map Division, Sanborn Maps Collection.

Site Number: 44-00367
Related District Number: 44-02280

Page 8	
--------	--

Crane Building Name of Property	Henry County
103-105 W. Monroe St Address	Mount Pleasant City

Location map

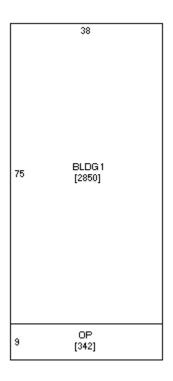


Site Number: 44-00367
Related District Number: 44-02280

Page 9

Crane Building Name of Property	Henry County
_103-105 W. Monroe St Address	Mount Pleasant City

Building footprint



Sketch by www.camavision.com


Henry County Assessor (https://beacon.schneidercorp.com)

Site Number: 44-00367
Related District Number: 44-02280

Page 10

Crane Building Name of Property	Henry County
_103-105 W. Monroe St	Mount Pleasant
Address	City

Historic images



100 block of W. Monroe St in 1890 (Free Press, May 1, 1890, scanned by HCHT)

Site Number: 44-00367
Related District Number: 44-02280

Crane Building Name of Property	Henry County
103-105 W. Monroe St	Mount Pleasant
Address	City



100 block of W. Monroe Street in the 1900s (HCHT Facebook album)

Site Number: 44-00367
Related District Number: 44-02280

Page 12

Crane Building	Henry
Name of Property 103-105 W. Monroe St	County Mount Pleasant
Address	City



100 block of W. Monroe Street in 1936

(Will Dyall photo from Maisie Green, HCHT Facebook album)

Site Number: 44-00367
Related District Number: 44-02280

Crane Building Name of Property	Henry County
103-105 W. Monroe St	Mount Pleasant
Address	City



100 block of W. Monroe Street in the early 1940s (HCHT Facebook album)

Site Number: 44-00367
Related District Number: 44-02280

Page 14

Crane Building	Henry
Name of Property	County
103-105 W. Monroe St	Mount Pleasant
Address	City



Spurgeon's in early 1960s (HCHT Facebook album)

circa 1948 storefront remodel

Site Number: 44-00367
Related District Number: 44-02280

Crane Building Name of Property	Henry County
103-105 W. Monroe St	Mount Pleasant
Address	City



East half of north side of square in July 1965 (HCHT collection)

Site Number: 44-00367
Related District Number: 44-02280

Crane Building	Henry
Name of Property	County
103-105 W. Monroe St	Mount Pleasant
Address	City



Building at 105-103 W. Monroe and corner building at 101 W. Monroe in 1970s (HCHT Facebook album)

Site Number: 44-00367
Related District Number: 44-02280

Crane Building Name of Property	Henry County
103-105 W. Monroe St Address	Mount Pleasant City



Building at 105-103 W. Monroe and corner building at 101 W. Monroe in September 1983 (*Mt Pleasant News*, September 15, 1983, HCHT clippings)

Site Number: 44-00367 Related District Number: 44-02280

Crane Building	Henry
Name of Property 103-105 W. Monroe St	County Mount Pleasant
Address	City



Site Number: 44-00367
Related District Number: 44-02280

Page 19

Crane Building	Henry
Name of Property	County
103-105 W. Monroe St	Mount Pleasant
Address	City

Digital photographs



Photograph 44-00367-001. South elevation, looking north (October 2023)

Site Number: 44-00367
Related District Number: 44-02280

Crane Building Name of Property	Henry County
103-105 W. Monroe St	Mount Pleasant
Address	City



Photograph 44-00367-002. Cast iron column detail on south elevation, looking north (October 2023)

Site Number: 44-00367
Related District Number: 44-02280

_Crane Building	Henry
Name of Property	County
_103-105 W. Monroe St	Mount Pleasant
Address	City



Photograph 44-00367-003. North elevation, looking southeast (October 2023)