OWA SITE INVENTORY FORM  State Historic Preservation Office  January 2016)	State Inventory Number:44-02243
Read the lowa Site Inventory Form Instruc his form. The instructions are available on ou	tions carefully, to ensure accuracy and completeness before completing ir website.
Property Name	
A) Historic name: <u>McCoid Building</u>	
3) Other names: 2023 downtown survey #	DT-058
Location	
A) Street address: 202 N. Jefferson St	
B) City or town: Mount Pleasant	( Vicinity) County: Henry
C) Legal description:	
Rural: Township Name: Township No.:	Range No.: Section: Quarter: of Quarter:
Urban: Subdivision: Original E	Block(s): 19 Lot(s): Lot 3 - S 1/2 of N 75'
Classification	
, , , , , , , , , , , , , , , , , , , ,	Number of resources (within property):
<ul><li>☑ Building(s)</li><li>☑ District</li></ul>	f eligible property, enter number of: If non-eligible property,  Contributing Noncontributing enter number of:
☐ Site	1 Buildings Buildings
☐ Structure	Sites Sites
☐ Object	Structures Structures
	Objects Objects
	1 Total _ Total
C) For properties listed in the National Req National Register status: $\square$ Listed $\square$ De-list	
<ul> <li>Por properties within a historic district:</li> <li>Property contributes to a National Register or low Property contributes to a potential historic distriction</li> <li>Property does not contribute to the historic distriction</li> </ul>	ct, based on professional historic/architectural survey and evaluation.
Historic district name: <u>Mt Pleasant Downtow</u>	n Historic District Historic district site inventory number: 44-02280
E) Name of related project report or multip MPD title Intensive Level Historical and Architectural	Historical Architectural Data Base #
Function or Use Enter categories (codes a	nd terms) from the Iowa Site Inventory Form Instructions
A) Historic functions	B) Current functions
02B03: COMMERCE/TRADE / law office	02B03: COMMERCE/TRADE / law office
Description Enter categories (codes and ter	rms) from the Iowa Site Inventory Form Instructions
A) Architectural classification	B) Materials
08D: Modern / Wrightian	Foundation (visible exterior): 10B: Concrete
	Walls (visible exterior): 03: Brick
	Roof: 15C: Rubber
	Other:

C) Narrative description  $\boxtimes$  SEE CONTINUATION SHEETS, WHICH MUST BE COMPLETED

Site Number: 44-02243 Address: 202 N. Jefferson St	City: Mt Pleasant County: IA District Number: 44-02280	
Statement of Significance		
A) Applicable National Register Criteria: Mark your opin Criterion A: Property is associated with significant events. Criterion B: Property is associated with the lives of significant p Criterion C: Property has distinctive architectural characteristics Criterion D: Property yields significant information in archaeology.	s.	
B) Special criteria considerations: Mark any special con  ☐ A: Owned by a religious institution or used for religious p ☐ B: Removed from its original location. ☐ C: A birthplace or grave. ☐ D: A cemetery		
C) Areas of significance Enter categories from instructions 05: Commerce	D) Period(s) of significance	
02: Architecture		
E) Significant dates Construction date  1956	F) Significant person Complete if Criterion B is marked above	
G) Cultural affiliation Complete if Criterion D is marked above	H) Architect/Builder Architect	
	Builder/contractor	
Bibliography  See continuation sheets for the list reset     Geographic Data Optional UTM references  See con     Zone Easting Northing NAD Zone     1 2     3 4		
Form Preparation		
	h by Lottie Schnicker & Joy Lapp Date: May 2, 2024  PC E-mail: sparkconsulting@octaspark.com Telephone: 319-200-9767  State: IA Zip code: 52403	
ADDITIONAL DOCUMENTATION Submit the following items with the completed form		
unique photo number.  3. Photo key showing each photo number on a monumber to indicate the location and directional visual state.	roperty/building name, address, date taken, view shown, and ap and/or floor plan, using arrows next top each photo iew of each photograph. g boundaries, public roads, and building/structure footprints. historic districts and farmsteads, and barns:	
State Historic Preservation Office (SHPO) Use Only E		
The SHPO has reviewed the Site Inventory and concurs with a  Yes No More research recomme This is a locally designated property or part of a local	ended	
Comments:		
Comments:		
Comments.		

Site Number: 44-02243
Related District Number: 44-02280

Page 1	
McCoid Building	Henry
Name of Property	County
202 N. Jefferson St	Mount Pleasant
Address	City

#### 7. Narrative Description

This is a one-story brick building constructed in 1955-56 as a law office. The building reflects the Wrightian style with several characteristic elements of small office buildings in this period. The brick is a multi-color tan brick, and it sits on a concrete foundation. The thickened roofline emphasizes the horizontal element at the top on the building, extending beyond the walls of the building as a wide eave. The north/left portion of the façade is recessed under the thickened roofline, with a vertical brick wall element at the north end. The entry is at the left/north in the recessed area, with a paneled wood door. The windows to the right have a planter built into the area in front of the windows, with the wall for the planter flush with the remainder of the façade. The south side has a series of windows placed high on the wall in various configurations. There is a set of three windows, a set of four windows, and then five individual windows. The windows have one-over-one-light double-hung sashes and concrete sills. The lintel at the top of the windows is behind the thickened roofline. The thickened roofline extends around the rear/southeast corner of the building for a short distance, above the rear entry with a transom window. The remainder of the rear/east elevation has five individual one-over-one-light double-hung windows with concrete sills and no lintel detail. This building retains a high level of historic integrity.

#### 8. Narrative Statement of Significance

The McCoid Building appears to be eligible for listing on the National Register of Historic Places as a contributing building within the potential Mount Pleasant Downtown Historic District. The building contributes to the historic commercial character of the downtown, and it reflects the period of downtown development in the 1950s. It is one of several office buildings constructed around the edges of the downtown in the 1950s and 1960s, reflecting this trend in the development of the downtown. The building retains sufficient integrity to convey its significance as a historic commercial building in a historic district.

Based on research and evaluation conducted to date, this building appears to be potentially individually eligible for listing on the National Register of Historic Places. The building is an excellent example of a small office building constructed in the 1950s reflecting the Wrightian style, and it retains a high level of integrity. It also operated as the law office of the McCoid family from 1956 to 2023, a prominent firm in Mt Pleasant. Further research and assessment of the interior features and modifications would be required for a full evaluation of the individual eligibility of the building.

#### Developmental history of property

The one-story brick office building at 202 N Jefferson was built in 1956-57 as the for Eugene McCoid for the law office of McCoid & McCoid.

The 1886 Sanborn map shows a two-story frame residence on Lot 3. The 1892 and 1899 Sanborn maps show the same two-story frame residence at this location, with the address noted as 204 N Jefferson. On the 1909, 1920, and 1942 Sanborn maps, the residence is gone. During this period, Lot 3 was part of the property to the south (Lot 4), where Seeley Memorial Y.M.C.A. was built in 1905, which then was sold to the school district in 1917 and remodeled for the high school. In February 1932, the building was destroyed by fire. On June 5, 1935, the Independent School District of Mt. Pleasant sold lot 4 and the S

Site Number: 44-02243
Related District Number: 44-02280

Page 2	
McCoid Building	Henry
Name of Property	County
202 N. Jefferson St	Mount Pleasant
Address	City

5' of lot 3 to the United States of America (Transfer Book "1", page 22). The new federal post office was then built on this corner site to the south.

On October 28, 1943, the Independent School District of Mount Pleasant sold the N 75' of Lot 3 of Block 19 to E.A. Hayes and FV Coles for \$1,500. On December 30, 1950, E.A. and Ruth S Hayes transferred their interested in the  $S\frac{1}{2}$  N 75' of Lot 3 to FV Coles. On July 9, 1956, Frank V Coles sold the  $S\frac{1}{2}$  N 75' of Lot 3 to Eugene C McCoid.

On October 4, 1956, the *Mt Pleasant News* reported that Attorney Eugene McCoid had plans to construct a new law office on the lot north of the post office. The new one-story building was to be about 34½ feet wide and 56 feet in depth and of brick construction (*Mt Pleasant News*, October 4, 1956, 1). On March 5, 1957, McCoid & McCoid, Attorneys at Law, announced that they were now located in their new office building at 202 N Jefferson Street (*Mt Pleasant News*, March 5, 1957, 8).

The office of McCoid & McCoid at this time was owned and operated by Eugene C. McCoid. John C. McCoid was the first attorney in the family to practice in Mt Pleasant starting in the 1890s, with his sons Paul H. McCoid and Eugene C. McCoid joining him to create McCoid, McCoid & McCoid by 1925. John was appointed as district judge and later died in 1950, and Paul then was appointed as district judge. Judge Paul McCoid died in January 1958.

The McCoid & McCoid law office is listed at 202 N Jefferson in the City Directories in 1957, 1960, 1962, and 1964. Eugene C. McCoid died on October 18, 1966, at age 66. He had resided in Mt Pleasant for his entire life, starting to practice law in 1925 with the firm of McCoid, McCoid & McCoid. He served as member of the Mt Pleasant school board for many years, and he served several years as Mt Pleasant city attorney. He was survived by his son David, at the University of Missouri Law School, and daughter Jean, at William Wood College ("E.C. McCoid, Well Known Attorney, Dies," *Mt Pleasant News*, October 18, 1966, 1).

In September 1968, David L. McCoid, son of the late Eugene C. McCoid, returned to Mt Pleasant upon graduation from law school, and he announced the re-opening of the law firm of McCoid & McCoid at 202 N. Jefferson St. He was noted as carrying on the tradition of a general law practice, which had been established by his grandfather John Calvin McCoid. He and his wife Marilyn had two young children, David II and Laura ("Reopens McCoid Law Offices," *Mt Pleasant News*, September 14, 1968, 1).

On January 14, 1970, the property was transferred from the estate of Eugene C.M. McCoid to David L McCoid (son), Jean B McCoid (daughter), and Roberta L McCoid (wife). On September 30, 1977, Jean B McCoid sold her interest in the S½ N 75' of Lot 3 to David L and Marilyn M McCoid.

The law firm was listed as McCoid & McCoid in the City Directories until 2001, when the name was changed to McCoid Law. McCoid Law is listed at 202 N Jefferson in the 2011 and 2023 City Directories. David L McCoid practiced law in that office until his death on December 28, 2022 (*Mt Pleasant News*, January 4, 2023, p. 6).

The property remains owned by David L. McCoid, in care of Two Rivers Bank.

Site Number: 44-02243
Related District Number: 44-02280

<u>Pag</u>	е	3

McCoid Building Name of Property	Henry County
202 N. Jefferson St Address	Mount Pleasant City

#### 9. Major Bibliographical References

Building and sign permits, City of Mount Pleasant, Iowa

City and telephone directories, Mt Pleasant:

Bowron, Watson. *Henry County Directory for 1859-60.* Burlington, IA: Watson Bowron, 1859. *Annawalt & Lawrence's Bi-ennial Mt Pleasant Directory.* Burlington, IA: Hawk-Eye Steam Printing House, 1867.

Annewalt, E.H., compiler. Mount Pleasant City Directory. Burlington: Daily Gazette, 1870.

Mount Pleasant City Directory for 1893. Mt. Pleasant, IA: Francis D. Craig, 1893.

Mason, George T. Directory of Henry County, Iowa, 1911-12. Mt. Pleasant, IA: The News, 1911.

Mount Pleasant Telephone Company. Telephone directories issued in 1913, 1915, 1918, 1921, 1925, 1927, 1937, 1939, 1944, 1948, 1950, 1952.

Groce, W.H. The City Directory of Mt. Pleasant, Iowa. Mt Pleasant: Groce, 1938.

Johnson Publishing Co. *Mt Pleasant, Iowa*. City directories issued in 1955, 1957, 1960, 1964, 1966, 1968, 1970, 1873, 1976, 1981, 1986, 1993, 2001, 2011. Manitowoc, WI: Johnson Publishing Co.

Cornerstones. Mt Pleasant: Mt. Pleasant Beautiful Committee, 1991.

Henry County Bicentennial Commission (HCBC). *The History of Henry County.* Dallas, TX: National ShareGraphics, Inc., 1982.

Henry County Historical Society. Vertical files and albums in files at Mt Pleasant Public Library.

Henry County Heritage Trust. Collection of historic images, in files and posted in Facebook albums. Collection in former Saunders School, Mount Pleasant, Iowa.

Henry County Recorder's Office / Henry County Auditor's Office. Property records, transfer books, and deed records. Henry County Courthouse, Mt Pleasant, Iowa

Jaynes, Peter H., ed. *Highlights of Henry County History 1833-1976.* Burlington, IA: Doran & Ward Lithographing Co., 1977.

Mount Pleasant, Iowa, Sesquicentennial, 1835-1985 (MPS). Mt Pleasant, IA: The Committee, 1985

Naumann, Molly Myers. *Architectural and Historical Resources of Mount Pleasant, IA.* National Register of Historic Places Multiple Documentation Form, May 1991. On file with the State Historic Preservation Office, Des Moines, IA.

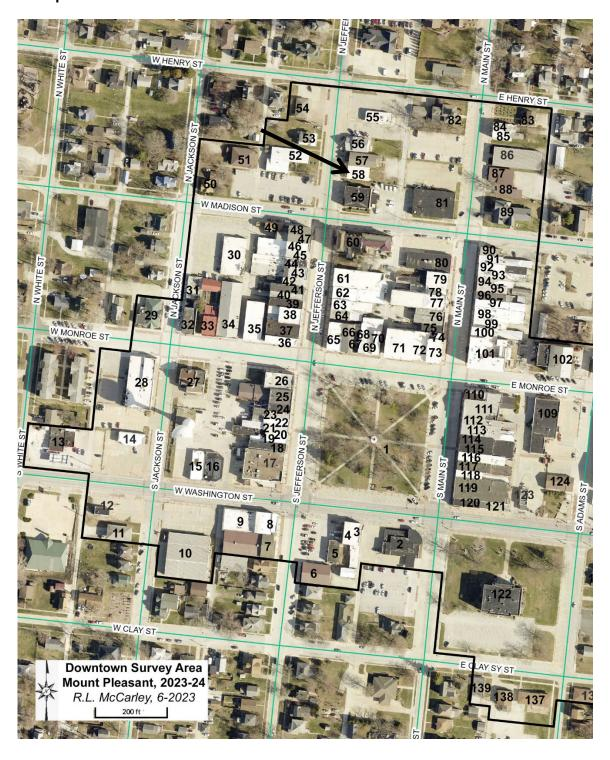
Sanborn Map Company. *Mount Pleasant, Iowa.* Fire insurance maps for 1886, 1892, 1899, 1909, 1920, 1942. Library of Congress, Geography and Map Division, Sanborn Maps Collection.

Site Number: 44-02243
Related District Number: 44-02280

Page 4	4
--------	---

McCoid Building Name of Property	Henry County
202 N. Jefferson St Address	Mount Pleasant City

### **Location map**

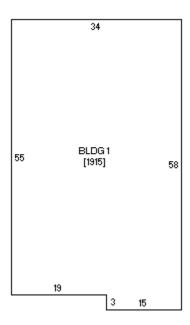


Site Number: 44-02243
Related District Number: 44-02280

ı ugc c
---------

McCoid Building Name of Property	Henry County
202 N. Jefferson St Address	Mount Pleasant City

## **Building footprint**



Sketch by www.camavision.com

Henry County Assessor (https://beacon.schneidercorp.com)

Site Number: 44-02243 Related District Number: 44-02280

Page 6
--------

McCoid Building Name of Property	Henry County
202 N. Jefferson St Address	Mount Pleasant City

## **Historic images**




East side of 200 block in 1974, looking southeast (Dyall set, HCHS binder, Mt Pleasant library)

Site Number: 44-02243 Related District Number: 44-02280

_		_
ບລ	2	•
Га	uc	•

McCoid Building Name of Property	Henry County
202 N. Jefferson St Address	Mount Pleasant City

## **Digital photographs**



Site Number: 44-02243
Related District Number: 44-02280

Page 8

McCoid Building Name of Property	Henry County
202 N. Jefferson St	Mount Pleasant
Address	City



Photograph 44-02243-002. South elevation, looking northeast (October 2023)

Site Number: 44-02243
Related District Number: 44-02280

Page 9

McCoid Building Name of Property	Henry County
202 N. Jefferson St Address	Mount Pleasant City



Photograph 44-02243-003. East elevation, looking west (October 2023)